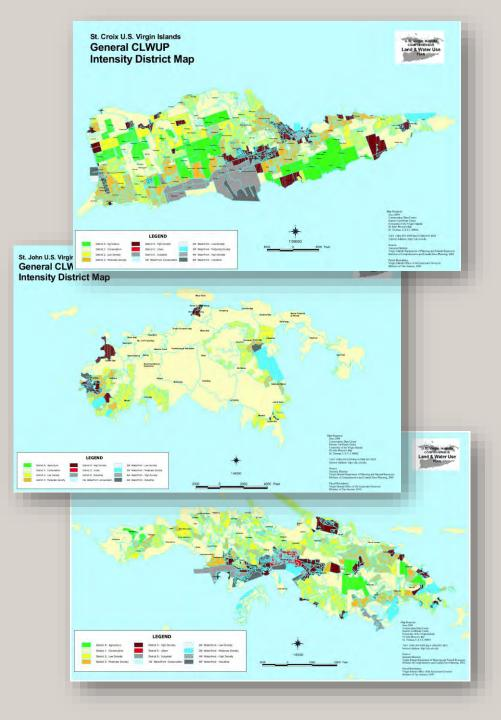
US Virgin Islands Comprehensive Land & Water Use Plan (Comp Plan)

Town Hall Meeting St. Croix

November 7, 2023



BACKGROUND



Key moments in USVI planning...


1970 – Chapter 2, Sections 30 – 35 establish the Planning Office and call for a "long-range comprehensive plan." **1987** - Governor's Reorganization and Consolidation Act of 1987 establishes DPNR and re-affirms the need for a "long-range comprehensive plan." **1990-1995** - 1st draft of a Comprehensive Land and Water Use Plan is crafted, but not approved by the Legislature **2004** – 2nd draft of a Comprehensive Land and Water Use Plan is crafted, but not approved by the Legislature. **2009** – Assessment of the Zoning & Subdivision Code **2011** – The Town's Blueprint



Key moments in USVI planning (cont.)... – DRAFT Development Code (Revised Zoning & Subdivision Code) (not adopted) – Transportation Master Plan – USVI Historic Preservation Plan – USVI Integrated Water Quality Monitoring & Assessment Report – Vision 2040 (economic development) – Virgin Islands Agricultural Plan – Long range comprehensive planning process is rekindled by DPNR.

THE COMP PLAN TEAM

The DPNR Team



DPNR Commissioner Jean-Pierre Oriol

LEAD STAFF

Leia LaPlace-Matthew Territorial Planner

Marlon Hibbert Coastal Zone Management Program Director

Hilary Lohmann Coastal Resilience Coordinator

The Consultant Team



NT Media Pro



Dover, Kohl & Partners



Horsley Witten Group



Design District Architects



Studio MAJJ



CHANT VI



Jaredian Design Group




Camoin Associates

The Town's Blueprint

CHARTOTTE AMALIE US VIRGINLISTANDS




Our Community. Our Economy. Our Future. A Vision of Prosperity for All





COMMUNITY INPUT SUMMARY



Team Experience in the USVI (Past and Ongoing)

THE PROCESS

PLANNING OUR FUTURE

Welcome

The USVI's Department of Planning and Natural Resources (DPNR) is creating a Comprehensive Land & Water Use Plan (USVI Comp Plan). This plan sets a shared vision for the USVI's future and a guide for how we can get there.

TOWN HALL MEETINGS AND OPEN HOUSES

NEXT ROUND OF MEETINGS IS NOVEMBER 7-13!

CLICK HERE for the advertising flyer. CLICK HERE to review project materials, including sketches of what proposed policy changes might look like if applied to well-known areas on each island (coming soon!).

Visit the Events page for information on times and places to "drop in" and visit our team at work. Check back soon for materials to review in advance of the meetings.

St. Croix Tuesday, November 7, 2023

UVI Great Hall

Open House at 4:30 PM - Meeting 5:30-7:30 PM

St. Thomas Thursday, November 9, 2023

Columban Hall - Holy Family Church

Open House at 4:30 PM - Meeting 5:30-7:30 PM

St. John Monday, November 13, 2023

Sprung Structure in Coral Bay (next to the Fire Station)

Open House at 4:30 PM - Meeting 5:30-7:30 PM



Annalis

St. John Town Hall



St. Croix Town Hall

Developing the Plan (the content)

- 1. Project BaselineFeb/Mar 2023
- 2. Community Values ("Formative Issues") July 2023
- 3. Draft Policies (visualize draft policies) Nov 2023

4. Future Land and Water Use Maps

5. Draft Plan

6. Final Plan

Every step of the way, we post materials to the website and check in with the public.

PLANNING OUR FUTURE

Welcome

The USVI's Department of Planning and Natural Resources (DPNR) is creating a Comprehensive Land & Water Use Plan (USVI Comp Plan). This plan sets a shared vision for the USVI's future and a guide for how we can get there.

TOWN HALL MEETINGS AND OPEN HOUSES

NEXT ROUND OF MEETINGS IS NOVEMBER 7-13!

CLICK HERE for the advertising flyer. CLICK HERE to review project materials, including sketches of what proposed policy changes might look like if applied to well-known areas on each island (coming soon!).

Visit the Events page for information on times and places to "drop in" and visit our team at work. Check back soon for materials to review in advance of the meetings.

St. Croix Tuesday, November 7, 2023

UVI Great Hall

Open House at 4:30 PM - Meeting 5:30-7:30 PM

St. Thomas Thursday, November 9, 2023

Columban Hall - Holy Family Church

Open House at 4:30 PM - Meeting 5:30-7:30 PM

St. John Monday, November 13, 2023

Sprung Structure in Coral Bay (next to the Fire Station)

Open House at 4:30 PM - Meeting 5:30-7:30 PM



- 1. Reconnaissance and Research
- 2. Project Website
- 3. Agency/Leadership Meetings
- 4. Small Group Interviews (virtual and in person)
- 5. Three Working Groups (each major island)
- 6. Town Halls and Open House sessions
- 7. Surveys
- 8. Social and Traditional Media

Every step of the way, we post materials to the website and check in with the public.



St. Thomas Town Hall



St. Croix Town Hall

TONIGHT: VISUALIZE DRAFT POLICIES

VISION


"WHAT IF?"

TODAY: Hands-on Planning





BIG IDEAS: Waterfront Public Spaces



BIG IDEAS: Waterfront Public Spaces



BIG IDEAS: Waterfront Public Spaces

Focus Areas 2 sample sites per island

review at planusvi.com



Comp Plan Community Values (draft July 2023)

I. Govern Effectively

II. Celebrate Out History & Culture

III. Provide Homes for Everyone

IV. Connect People, Commerce, & Places

V. Protect Natural Resources

VI. Improve & Maintain Quality of Life

VII. Mitigate the Impacts of Climate Change

VIII. Build Economic Opportunity & Resilience

XI. Sustainability & Stewardship

X. Development, Redevelopment, Restoration & Conservation

review at planusvi.com





Connect People, Commerce and Places

draft guiding principles & policy directions



Increase walking and biking safety and opportunities, prioritizing commercial and mixed-use areas; invest in VITRAN; explore roadway designs that include green infrastructure

Protect Natural Resources

draft guiding principles & policy directions



Protect sensitive areas (guts, floodplains, wetlands, coastal areas, steep slopes, mature forests, etc.)

Protect Natural Resources

draft guiding principles & policy directions




Use best practices in site and landscape design to manage stormwater and reduce flooding

Improve and Maintain Quality of Life draft guiding principles & policy directions




Public access to services, healthcare facilities, open spaces, recreation, shoreline areas

Sustainability & Stewardship draft guiding principles & policy directions



Strengthen infrastructure against current and projected climate impacts, including hurricanes, flooding, sea level rise, heat and others.

Development, Redevelopment, Restoration, & Conservation draft guiding principles & policy directions



Identify areas where existing buildings can be reused, and areas where walkable mixed-use development should be encouraged. Identify where investment in infrastructure be made (water, sewer, roads, sidewalks, etc.)

DRAFT

"STARTER SKETCHES" FOR DISCUSSION

Focus Area: Sunny Isle, St Croix

Sketches to Demonstrate:

- Potential for retrofit of commercial center
- Stormwater / green infrastructure upgrades
- Connectivity







Site Tour with the Working Group







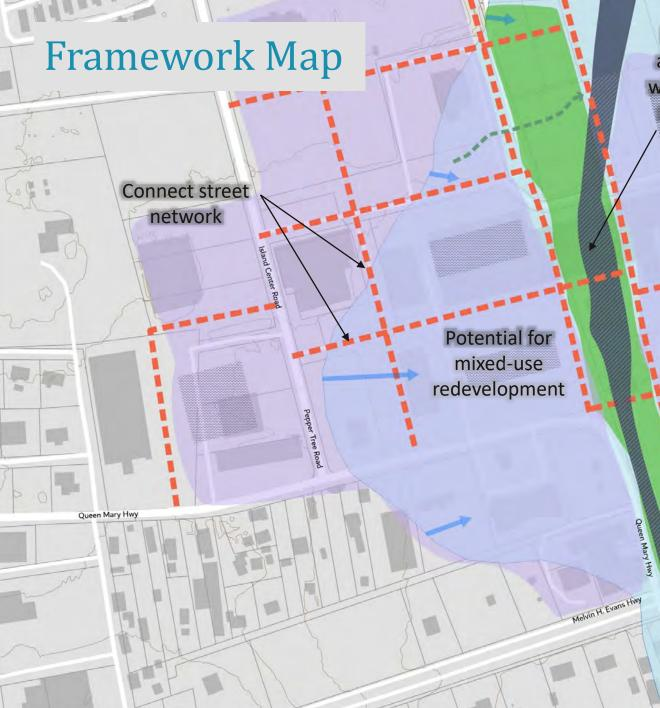




Existing Conditions

AND THE REAL

0



Improve drainage along alignment of existing gut with green infrastructure / stormwater retention in new public open space

> improved green infrastructure can reduce area impacted by flooding

Existing flood zone

Queen Mary Hwy

DRAFT

Queen Mary H



What if? Potential Future Conditions

回回

面田田

面面面

-

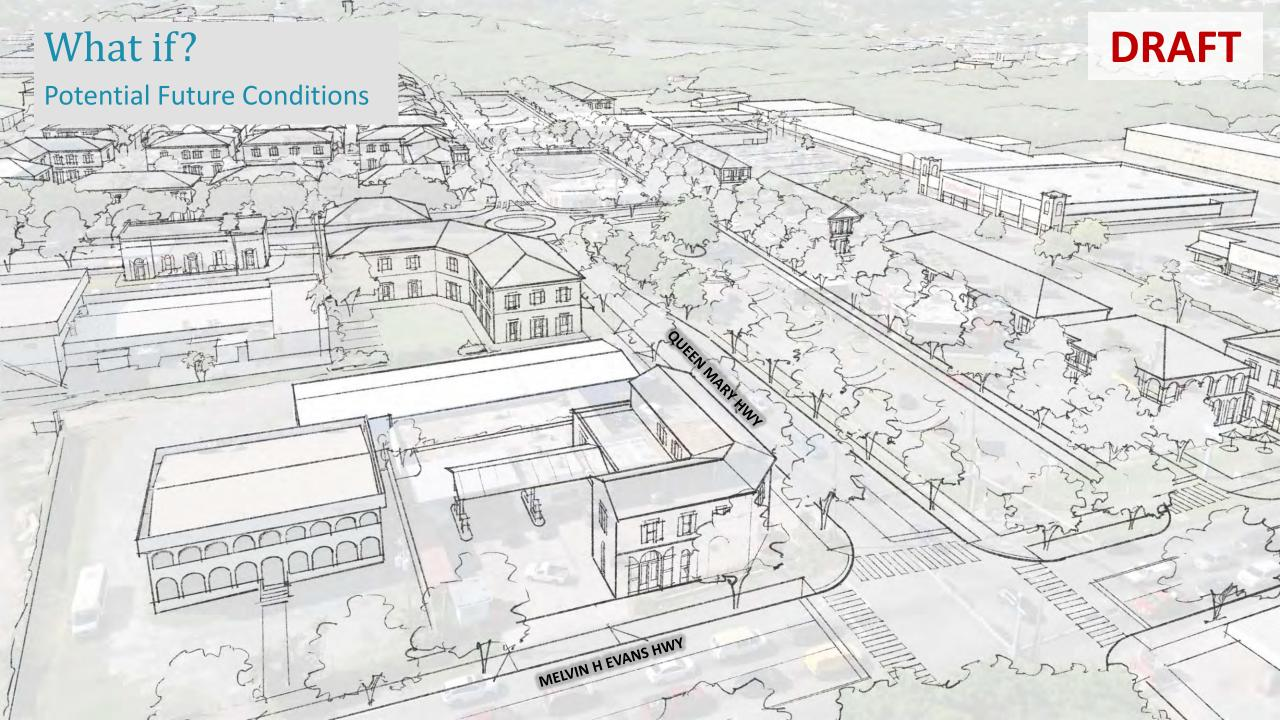
QUEEN MARY HIMA

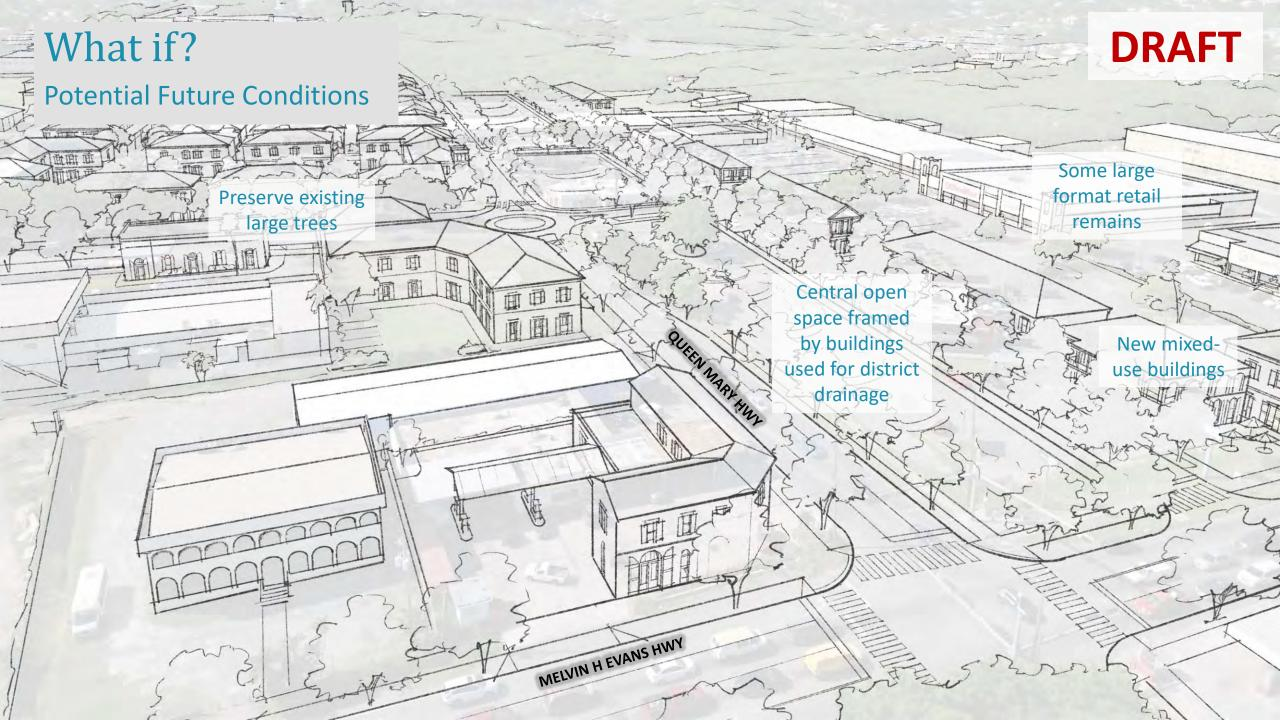
H

MELVIN H EVANS HWY


THE PERSON I







DRAFT

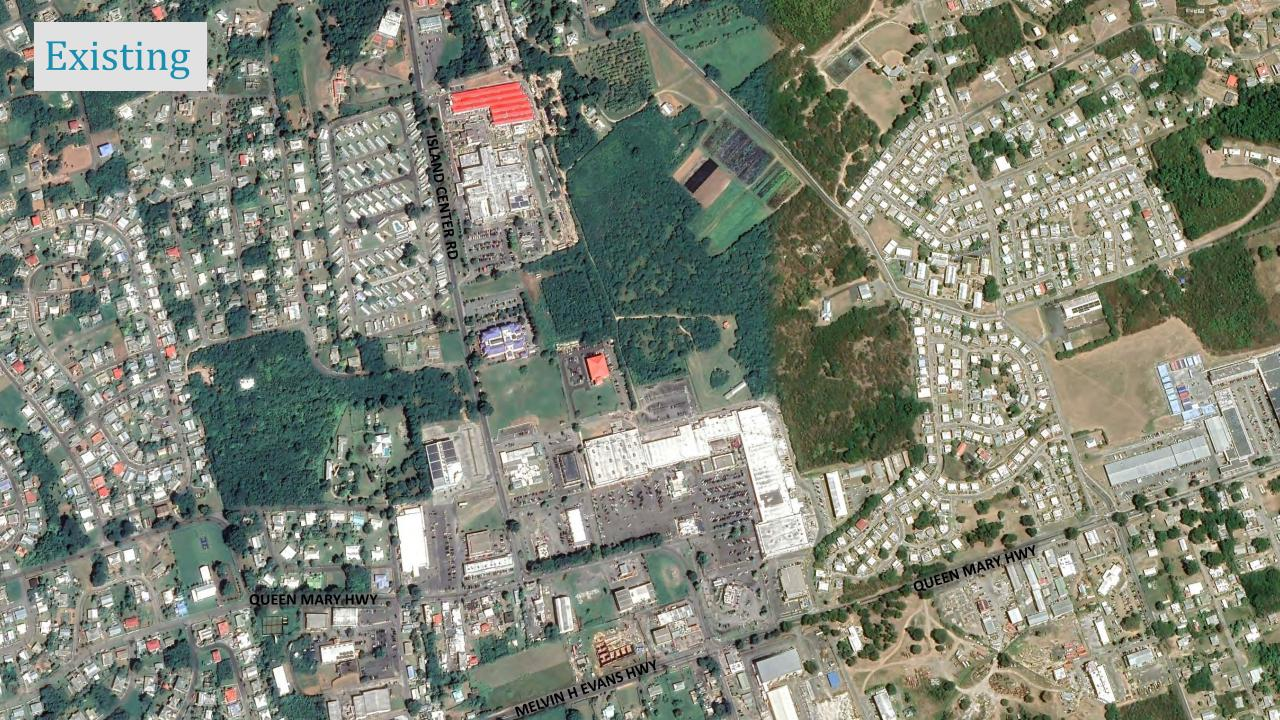


Community-scale floodable green space

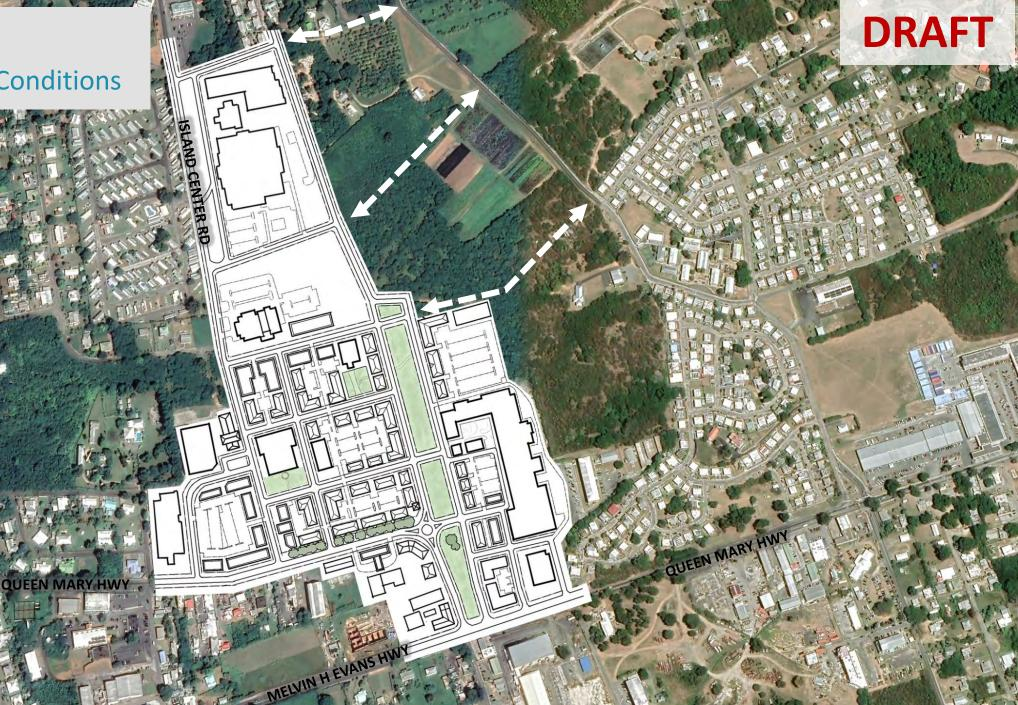
DRAFT



Community-scale floodable green space



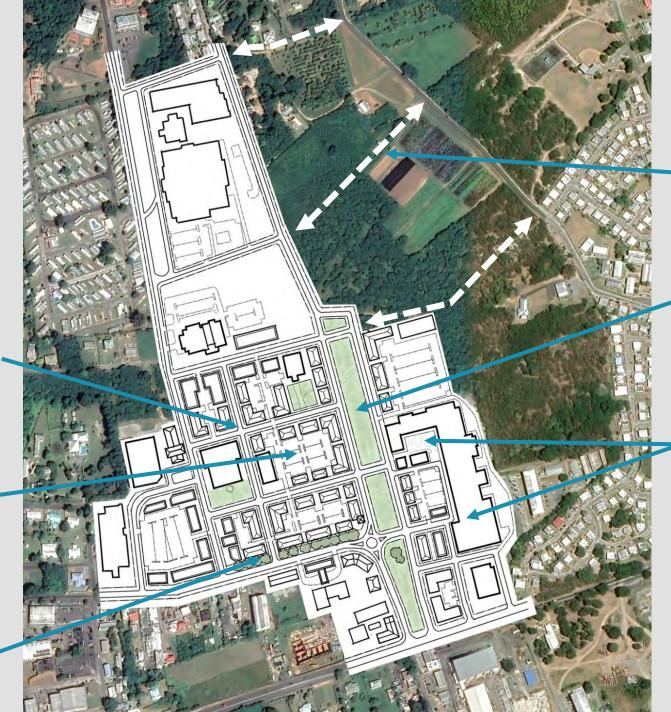
What if? Potential Future Conditions



Existing shopping center retrofit into walkablesized blocks and streets with a mix of uses

Mid-block parking can – also serve as stormwater retention space

Preserve large trees -



DRAFT

Potential new street connections

Central depressed green serves as stormwater retention & accommodates high flows

 Portions of existing shopping center could remain, including playground / amphitheater



Focus Area: Northside Road / 5 Corners

- The alpha and the deal have been

Sketches to Demonstrate:

- Intersection design / improve walkability
- Potential for mixed-use development



5 Corners Intersection

25

214

RUTE

MAG

prosola

340-201-4752

FINANCING SO DOWN AVAILABLE









Existing Mixed-use Buildings

Lisa Mc Mahon, MD Family Practice

CHA 90

Existing Pedestrian Conditions

6

"all's

Existing Conditions

Framework Map

Northside Road

DRAFT

-

Connected sidewalk / enhanced Mi streetscape to (i improve walkability Main Princess Road

Rattan Road

Mixed-use corridor (include housing, retail, neighborhood services)

Pedestrian connection

Eillanaet Dive

Improve intersection

ess Road

design

Northside Road

Existing Conditions

NORTHSIDE RD

10

LITTLE PRINCESSE RD

In

MAIN BRINCESS | NORTHSIDE RD

Rarianeo

3

-

-1

11 11

1NP


10 a







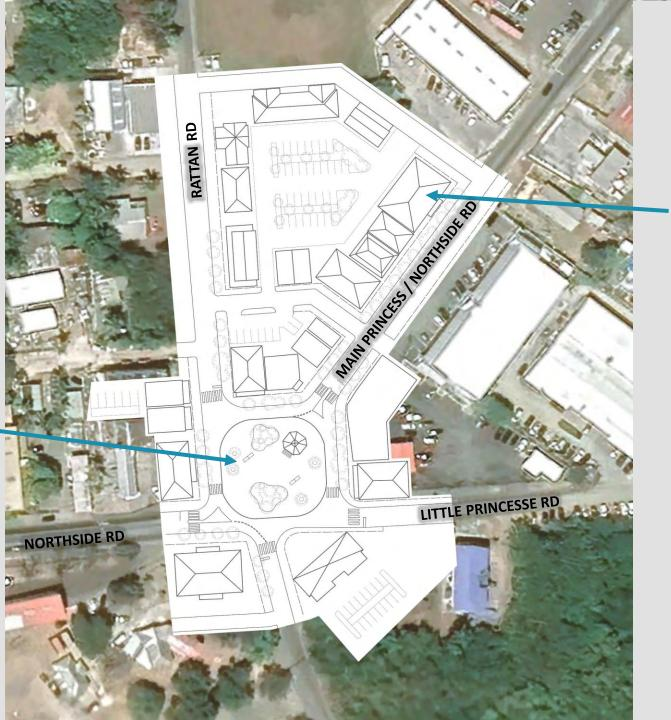
Existing Conditions



DRAFT

What if? Potential Future Conditions

"Square-about" improves pedestrian conditions and forms new public space



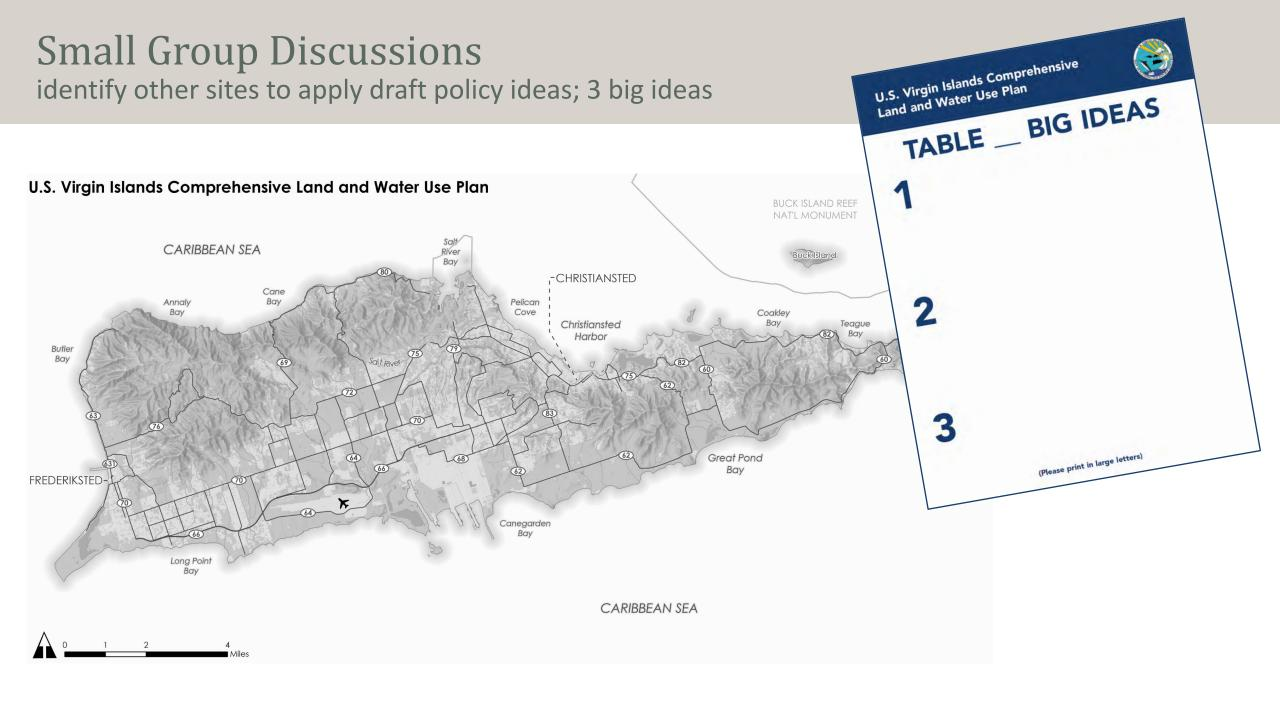
DRAFT

New mixed-use development is street-oriented (with parking behind) to frame public space

WORKING IN SMALL GROUPS

Small Group Discussions review the starter sketches, create your own framework map





Drop in to Open Studio Hours **Tomorrow** (Wednesday Nov. 8):

9am – 3pm: Office of Disaster Recovery 402 Strand Street – Frederiksted

4pm – 7pm: Leatherback Brewery 9902 Industrial Park

More information and input: **www.planusvi.com**

Next steps (early 2024):

Draft Future Land Use Maps

Next Town Hall

USVI Comprehensive Land & Water Use Plan (USVI Comp Plan)



TOWN HALL MEETINGS

Give feedback on what future implementation of the VI Comp Plan could look like.

St. Croix November 7 5:30-7:30 pm @ UVI, Great Hall

St. Thomas November 9 5:30-7:30 pm

@ Columban Hall,Holy Family Church

St. John November 13

5:30-7:30 pm @ Sprung Structure, Coral Bay For more information

Visit:

www.PlanUSVI.com

Contact: (340) 773-1082



